Public Works Updates


SAFE ROUTES TO SCHOOL TASK FORCE NOVEMBER 16, 2023





PW Updates

- Active Transportation Plan
- Safe StreetsNominationProgram
- Slow the Fast Down Campaign
- Additional Announcements & Updates
- ContactInformation



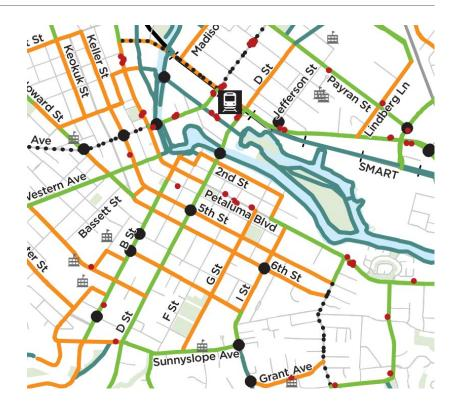






Active Transportation Plan

- Identifies and prioritizes infrastructure improvements and other efforts to encourage walking & biking
- Maps available for feedback at <u>cityofpetaluma.org/active-transportation-plan</u>
- Comments received by 11/19 can be incorporated in next map revision

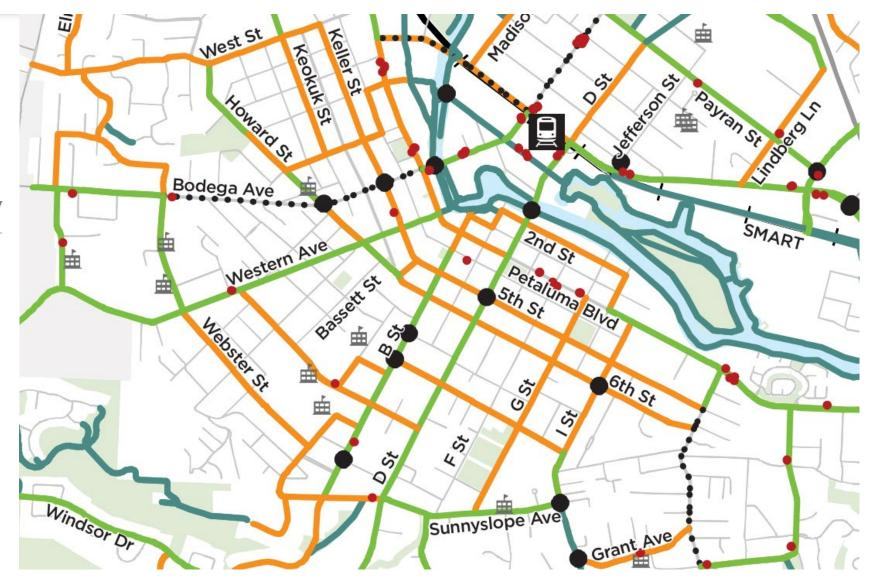


Envisioned Bicycle Network

- Trails off-street paths for bicycles and/or pedestrians, paved or unpaved
- On-Street Bike Lanes painted on pavement with or without buffers or barriers from vehicle traffic
- Neighborhood Greenways signage, lane markings, and traffic calming measures on small, residential streets for bikes and vehicles to share the road
- •••• Facility type to be determined pending corridor study
- Intersection Improvements
- Bus Stops
- Petaluma SMART Station
- Petaluma North SMART Station (planned)
- Parks

Full map and feedback form available at

<u>cityofpetaluma.org/active-</u> <u>transportation-plan</u>

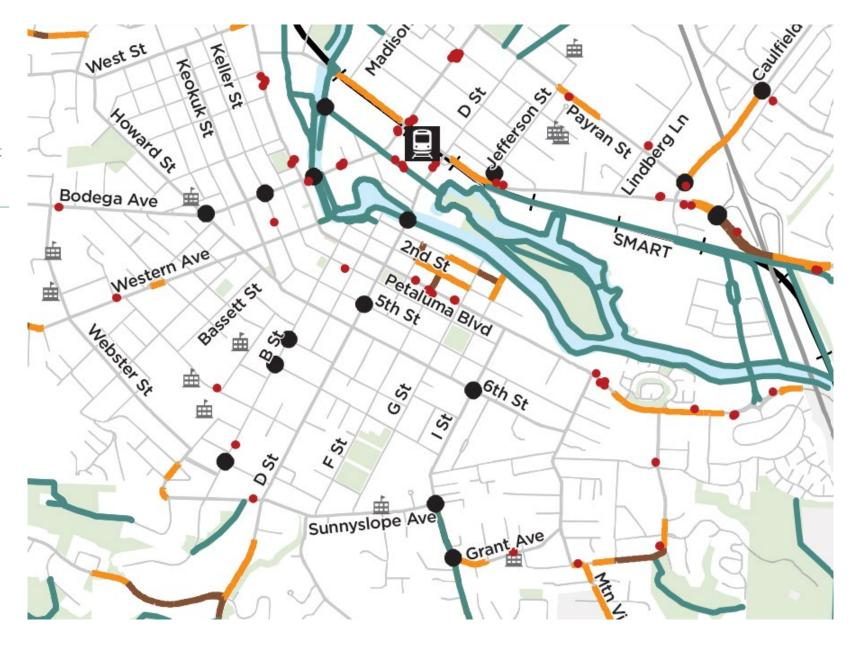


Sidewalk Gaps and Envisioned Trail Network

- Trails off-street paths for bicycles and/or pedestrians, paved or unpaved
- Sidewalk Gap no sidewalks on on one side of street
- Sidewalk Gap no sidewalks on both sides of street
- Intersection Improvements
- Bus Stops
- Petaluma SMART Station
- Petaluma North SMART Station (planned)
- Parks

Full map and feedback form available at

<u>cityofpetaluma.org/active-transportation-plan</u>





Active Transportation Plan Timeline

	JUL	AUG	SEP	ОСТ	NOV	DEC	JAN	FEB	MAR
Interactive Map, Feedback Form, & Open House									
PBAC Status Updates & Targeted Feedback									
Draft Plan - Staff Review									
Draft Plan - PBAC Review									
Draft Plan - Planning Commission Review									
Draft Plan - City Council Review									

Safe Streets Nomination Program

- Nominate streets for traffic calming or safety improvements
- Accessible, transparent, datadriven
- Prioritizes streets with speeding and safety issues, esp. near schools and parks
- Now available at cityofpetaluma.org/ssnp



Slow the Fast Down Campaign

It's not about how fast you get there in Petaluma, but how you arrive. "Slow the Fast Down" is our campaign to ensure every drive is a safe one.

Take the pledge and request bumper stickers, car magnets, and yard signs at cityofpetaluma.org/slowthefastdown



Follow-Ups from October Meeting: McDowell Elementary

- Work order for school zone signage, reduced speed limits, and speed feedback signs issued
- Walk audit scheduled: Thu., 11/30, 8-9:30 AM
- Bus drivers asked to slow to 15 MPH on McGregor Ave



Transit Announcements

- Petaluma Transit to host "Stuff a Bus" toy and food drive December
 2; details TBD
- Fare-free weekends from 11/25-12/31 to promote car-free visitation to Downtown for holiday shopping and dining



Contact Information & Resources

- Transportation Planning & Engineering: <u>safestreets@cityofpetaluma.org</u>
- Petaluma Transit: <u>transit@cityofpetaluma.org</u> / 707-778-4460 / <u>transit.cityofpetaluma.net</u>
- City Bike Map: <u>cityofpetaluma.org/bikemap</u>
- Report an Issue (Hazards & Quick Fixes): <u>cityofpetaluma.org/issues</u>
- Safe Streets Nomination Program (Traffic Calming & Safety Improvements): <u>cityofpetaluma.org/ssnp</u>
- Slow the Fast Down Campaign: <u>cityofpetaluma.org/slowthefastdown</u>