





**METROPOLITAN** TRANSPORTATION **COMMISSION** 







#### PARTICIPATING PETALUMA SITES

**ENROLLED for 24-25:** 

Corona Creek Elem

**Grant Elem** 

Loma Vista Immersion Academy

Mary Collins at Cherry Valley

McDowell Elem

McKinley/PACS

McNear Elem

Meadow Elem

Miwok Elem

Petaluma Junior High School

Sonoma Mountain Elementary (new)

The Spring Hill School

Valley Vista Elem

MAY STILL

**PARTICIPATE** 

(based on past

participation):

Live Oak Charter

Kenilworth Middle

School

River Montessouri

# 2024-25 PROGRAM COMPONENTS



- Evaluation: Student Address Maps, Arrival/Departure Tallies Fall 2024
- Walk/Roll to School (or Anywhere) Encouragement & events
- 2<sup>nd</sup>-5<sup>th</sup> Grade Bike/Ped Classroom Lessons
- 4<sup>th</sup> Grade Bike Rodeos
- Middle School "Drive Your Bike" Lessons
- Middle School Bike Clubs/Rides/Youth Engagement
- Community On-Bike Education & Outreach
- Engineering/Enforcement Support (SRTS Task Forces & Walk Audits)

## SRTS WALK AUDITS/SITE ASSESSMENTS

#### 2023-24

McDowell (11/30/23)

McKinley (1/16/24)

Petaluma HS (2/8/24)

Loma Vista (3/14/24)

La Tercera (4/16/24)

Miwok (4/30/24)

Casa Grande (6/3/24)

OTHER SITES: St. Vincents
Elem, San Antonio HS, St.
Vincent's HS, River Montessouri

#### 2024-25

Valley Vista/PJH/The Spring Hill (8/29/24)

McNear (9/13/24)

Meadow (11/12/24)

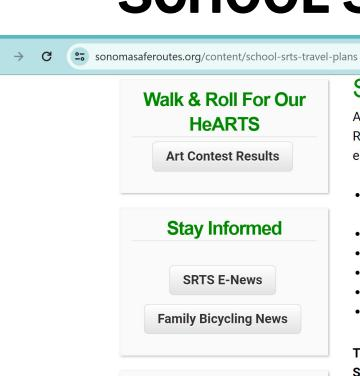
Corona Creek/Kenilworth (Dec/Jan – TBD)

Sonoma Mountain (Jan/Feb – TBD)

Grant (Feb/March - TBD)

Mary Collins at Cherry Valley (March/April – TBD)

#### SCHOOL SRTS TRAVEL PLANS







#### School SRTS Travel Plans

A Safe Routes to School "Travel Plan" is a document that captures information and data to support Safe Routes to School programming and projects at a school site. Travel plans include some or all of the following elements:

- Information re: the school site's engagement with the Sonoma County SRTS education/encouragement programming
- Data on how students travel to/from school
- Data on how many students live in the walkable/bikeable distance of school
- Documentation of barriers to active transportation
- · Walk Audit/site assessment results
- Other relevant data such as walkability maps, collision data, etc.

The below travel plans are from Sonoma County schools that have either engaged with the Safe Routes to School program in 2023-24, or who relevant data is available for in one or more of the above elements.

#### Cloverdale:

Jefferson Elementary

Healdsburg/North County:

Healdsburg Elementary (Fitch Mountain Campus)

#### Petaluma/Penngrove:

- Corona Creek Elementary
- Grant Elementary
- · Live Oak Charter School
- Loma Vista Immersion Academy
- Mary Collins School at Cherry Valley
- McDowell Elementary
- McKinley Elementary





公

# WALK & ROLL TO SCHOOL ENCOURAGEMENT PROGRAM

**September:** Back to School Map & Meet Up Challenge

October: International Walk & Roll and Safety Month

**November:** Ruby Bridges Walk to School Day/Month

**December:** Wacky Winter Walk & Roll

January: n/a

February: Walk & Roll for Our Hearts

**March:** March of the Penguins

**April:** Walk & Roll for the Earth

May: Bike to School Day

Monthly "Walk & Roll to School Days" first week of each month, October-May & Monthly Challenge

Monthly Walk & Roll to School Challenge Activity – chance to win a fun prize!

Variety of promotional Resources provided to schools to support all forms of outreach

#### INTERNATIONAL WALK & ROLL & SEPTEMBER CHALLENGE

# INTERNATIONAL WALKSROLL TO SCHOOL DAY

HAVE FUN, REDUCE TRAFFIC, GET HEALTHY & BE GOOD TO THE EARTH!

WEDNESDAY, OCT 9

WALK& ROLL ANYWHERE



INTERNATIONAL WALK&ROLL TO SCHOOL DAY

WEDNESDAY

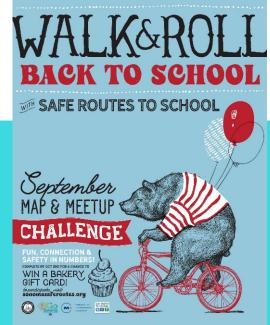
OCT 9











#### MONTHLY WALK/ROLL CHALLENGES



# MAP & MEETUP CHALLENGE

This September, we challenge you to map your safe route to school and meet up with others for fun, connection, and safety in numbers! Challenge participants will be entered into a drawing for a gift card to a local bakery, to fund treats for a future morning walk or roll outing for your family or group!

To participate, indicate what you accomplished this month and turn in your sheet to SRTS by Wednesday, October 2nd.

#### **ROUTE TIPS**

**CONSIDER ROUTES THAT HAVE:** 

- · Not many cars or lower traffic
- · Low speed limits; cars driving slowly
- · Bike lanes, sidewalks or paths
- · Clearly marked crosswalks
- · Other people walking and biking
- · Bright lighting when/if it's dark

Ш	WE MAPPED OR PLANNED OUR ROUTE TO SCHOOL FROM HOME OR FROM ANOTHER	LOCATION
	WE WALKED OR BIKED TO SCHOOL WITH ONE OR MORE OTHER FAMILIES THIS SE FOLLOWING DATESI (Each GROUP date is an entry into our drawings, up to 4 entries)  DATE  DATE  DATE	TEMBER ON THE
	MORE THAN 3 TIMES? LET US KNOW HOW MANY FOR A BONUS ENTRY!  MEET UP DETAILS (Ex: We met with two other families at Lucchesi park and biked to sc	
	NUMBER OF PEOPLE IN OUR FAMILY OR WALK & ROLL GROUP	
	(Optional) EMAIL A PICTURE OF YOUR FAMILY/GROUP AT YOUR MEET UP OR ON YOUR ROUTE FOR A BONUS ENTRY — HOLD UP A SIGN SAYING "SKTS MEET UP CHALLENGEI" IN OK TO SHARE PICTURE NOT OK TO SHARE PICTURE	







METROPOLITAN
TRANSPORTATION
COMMISSION



to participate, visit sonomasaferoutes.org



CONTACT INFO

(EMAIL AND/OR PHONE NUMBER, FOR OUR DRAWING)

Take a picture or scan of your completed form and email at saferoutes@bikesonoma.org or

mail to SRTS, PO Box 3088, Santa Rosa, CA 95402. Entries must be received by Wed, Oct 2nd.



**FULL NAME** 

SCHOOL

@sonomacountysaferoutes

#### MONTHLY WALK/ROLL CHALLENGES



#### WALK& ROLL ANYWHERE



## EVERY DAY, CIRCLE THE WAY(S) YOU TRAVELED: WALK, BIKE, SCOOT OR SKATE

At the end of the month, count up how many symbols you circled and record the number below. Then write a one sentence statement about why it's good for you or the earth to walk and roll!



WALK AND ROLL IS...

Entries may be submitted via email at saferoutes@bikesonoma.org or mailed to SRTS, PO Box 3088, Santa Rosa, CA 95402. Entries must be received by Monday, November 4, 2024.







METROPOLITAN
TRANSPORTATION
COMMISSION



FULL NAME		Carlo Carlo
SCHOOL		Way (
HOME ROOM TEACHER	GRADE	

0011	A-12					
	_	1 2 2	2	3	4	5
~		方面			大多	
· ·	~	<b>3</b> 7	<b>3</b> 7		办法	
方為	方為	方為	方為	10 <b>六</b> 泰	11 <b>六</b> 泰	12 <b>六</b> 豪
					办法	
13	14	15	16	17	18	19
					方面	
<b>む</b> 江					办法	
20	21	22	23	24	<b>25</b>	<b>26</b>
					方面	
<b>V</b> X					办法	<b>犯</b> 從
27	28 * *	29 * * *	30 & &	31 * *		~
700	700	7 6	700	方面		eroutes.org
$\mathcal{L}_{\lambda}$	<b>1 1 1</b>	水水	办外	<b>√</b> √	SAFE ROUTE	S TO SCHOOL

f @ @sonomacountysaferoutes

#### SUPPORT FOR FORMING BIKE TRAINS

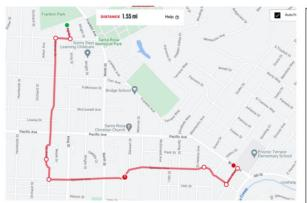


## CELEBRATE NATIONAL BIKE TO SCHOOL DAY & Join the Proctor Terrace Bike Train! Wednesday, May 8th

Join other students & parents and bike to school together!

The Bike Train will meet Franklin Park, where King Street dead ends at the park, at 7:35am!

#### ROUTE:



Every rider must have a helmet, and a well working bicycle with tires fully inflated!

Parents are welcome to join.

\*Note: There will be no organized bike train in the afternoon—Parents, please make arrangements for your kids to get home.









# 26 Schools formed Bike Trains (6 Petaluma), 34 bike train routes (12 Petaluma) last May!



#### How To Lead A Bike Train

For additional information and guidance on how to safely lead a bike train:

- Download our Sonoma County Safe Routes to School Bike Train Guidelines
- Watch our Sonoma County Safe Routes to School "Tips for a Successful Bike Train" video

#### Sample Bike Train Promotional Flyers & Maps (Download And Modify With Your Own Content)

- Sample Eng/Span Flyer #1 single route (<u>Proctor Terrace Elementary School, May 2024</u> MS Word) (<u>PDF to view</u>)
- Sample Eng/Span Flyer #2 two routes (Santa Rosa French American Charter School, May 2024 MS Word) (PDF to view)

A SRTS Community Partner in the City of Petaluma who supported the formation of Bike Trains in Petaluma for the May 2024 Bike to School Day event, created THIS BIKE TRAIN MAP using Google My Maps, to help spread the word about where Bike Trains were taking place that day, and how parents and students could join. Their efforts had an impact: the City of Petaluma had the highest percentage increase of kids biking to school on Bike to School Day of any jurisdiction in Sonoma County! Maps like this can be created and shared for one or more routes, for one event, or for bike trains that operate more regularly.

Other tools for creating and sharing Bike Train map include RidewithGPS and MapMyRide

<u>Contact us</u> for additional guidance and support in identifying Bike Train routes, how to lead a bike train, creating a flyer, or any other questions you may have!

#### LEARN TO RIDE A BIKE LESSONS

WINDSOR, PETALUMA & SANTA ROSA (AUG-NOV & FEB-JUNE)

## FAMILY BICYCLING LESSONS

IN PERSON, ON-BIKE LESSONS

# Learn to Ride a Bike — for Kids

Wednesdays in Petaluma

**Summer/Fall 2024 Dates:** 8/14, 9/11, 10/9, 11/6

For rates & registration, visit cityofpetaluma.org

















### **FAMILY BIKE WORKSHOPS & RIDES 2024**

Lucchesi Park: 6/22/24

Sonoma Mountain

Elementary: 10/19/24





### IN PERSON! ★ \* ★ ★

Sonoma Mountain Elementary School

SATURDAY, OCTOBER 19TH 10am-12:30pm Pre-Registration Required

www.bikesonoma.org/family-bike-workshops





#### STUDENTS REACHED WITH SRTS EDUCATION

Grade	# schools served Aug- June	# students Aug-June
2 <sup>nd</sup> -3 <sup>rd</sup>	36/12	2452/564
4 <sup>th</sup>	41/10	2357/435
5 <sup>th</sup>	34/9	1919/383
Middle School (6-8th grade)	13/1	1609/243
Community (LTR's FBW's, Camp)	n/a	171/50
Total	n/a	8508/1675

8508 Students (1675 Petaluma) received education in 2023-24